# SEKIMOTO LAB.

By acquiring, integrating, and analyzing the big and heterogeneous spatial data of people, things, and events, we aim to comprehend the past, now



and future of urban system to discover and tackle the major issues that cities face.

Department of Human and Social Systems

Spatial Information Science

Department of Civil Engineering, Department of Advanced Interdisciplinary Studies, Graduate School of Engineering

http://sekilab.iis.u-tokyo.ac.jp

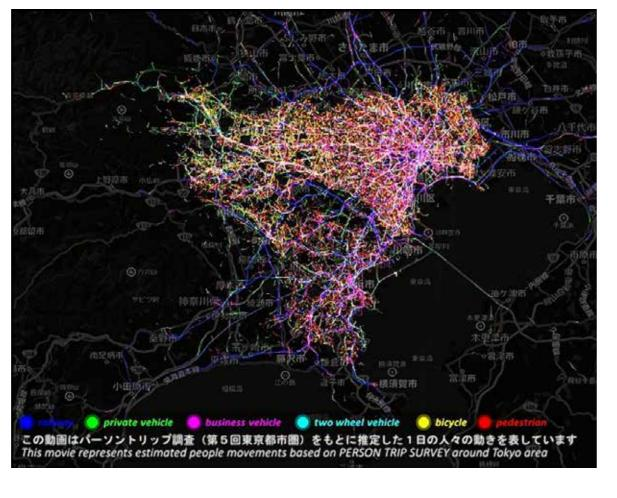
# Urban Data Analysis and Understanding Human Behavior

In recent years, the challenges faced by dynamically changing cities have become complex and diverse, and cannot be easily solved by specific powers or money alone. In such a context, the power of information is needed to bring together and connect the diverse strengths and aspirations of various people. In other words, with the effective use of information technology, anyone can gradually move society forward. I would like to explore the information technology of cities, which focuses on people and forms the foundation of society.

### **Estimating People Flow by Sensing and Modeling Human Behavior**

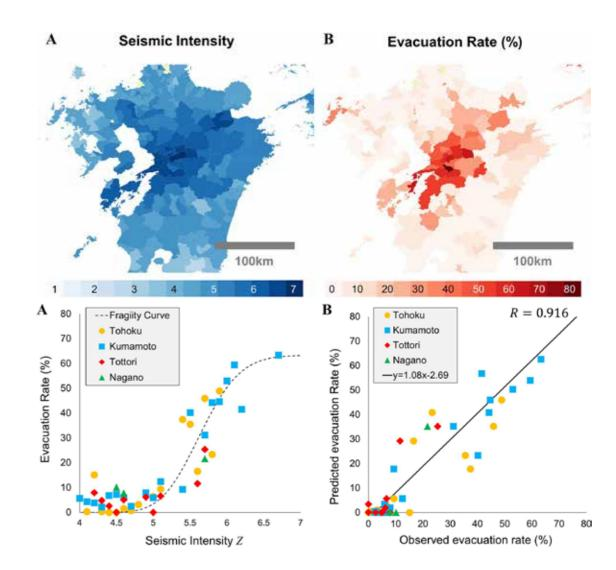
# People Flow Dataset Reconstruction

Develop minute-to-minute people mass movement location data and provide the public datasets to society.



# Human Mobility Analysis in Disasters

Measure the anomaly of people flow in cities to disasters using GPS Data collected from smartphones.



#### Prompt and Low Cost Urban Infrastructure Monitoring System

#### **Road Monitoring**

Monitor road damage by image processing using smartphone and deep learning at low cost.



On board Smartphone Road damages

#### **Urban Sky Monitoring**

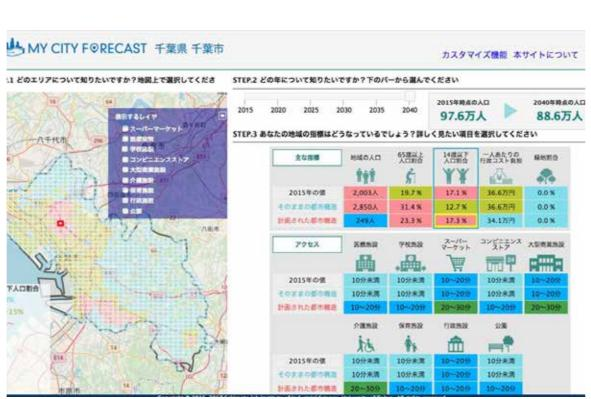
Monitoring aircraft above the city and measuring traffic volume by image processing techniques.



## Operating Cities by Designing and Establishing Information Distribution

#### **Urban Planning**

Simulate future urban structure and visualize the results with familiar indicators.



https://mycityforecast.net

#### **Digital City**

Build a digital twin platform by utilizing dynamic real-time geospatial big data.



https://www.digitalsmartcity.jp/

