## D. Yamazaki LAB.

## [Global Hydrological Cycle: Monitoring & Prediction]

Department of Human and Social Systems

Global Hydrology / Global Hydrodynamics

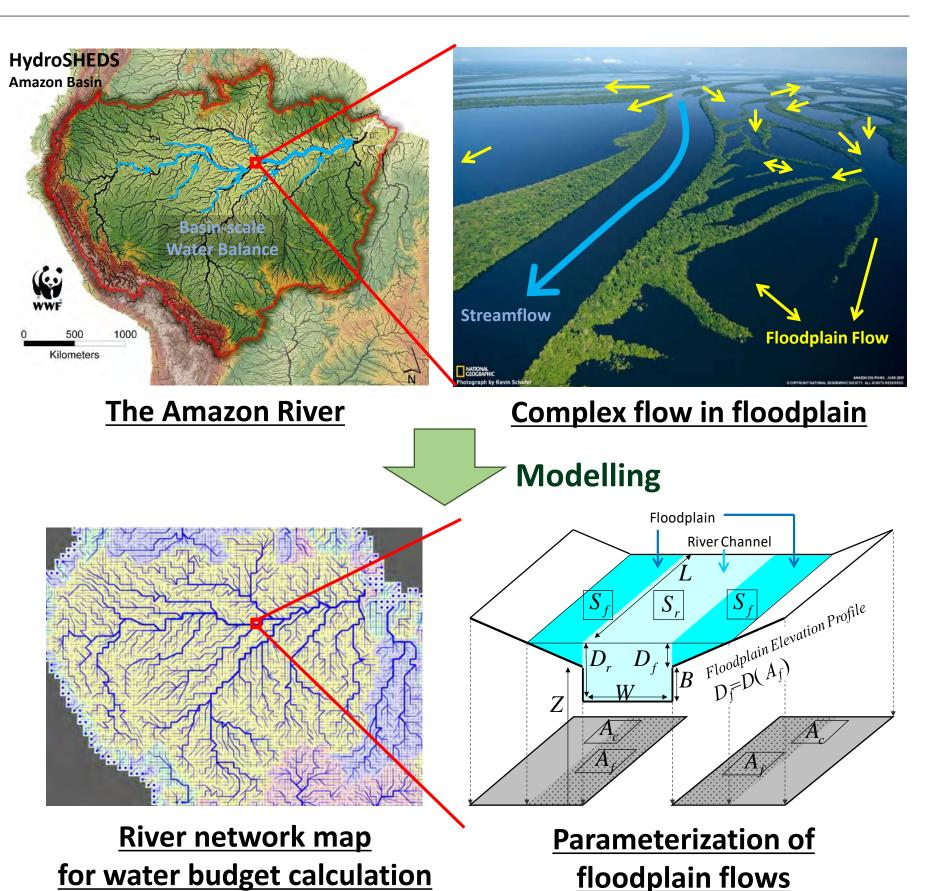
Department of Civil Engineering

http://hydro.iis.u-tokyo.ac.jp/~yamadai

## How can we simulate the complex water flow in continental rivers?

Flood is one of the most hazardous disasters in the world. Flood simulation by computer models is an essential tool for real-time flood forecast & quantitative flood risk assessment. However, it is still difficult to model complex flow dynamics of the continentalscale rivers, such as the Amazon or the Mekong, because we have to simultaneously consider ~1000km scale water budget and ~1m scale topography.

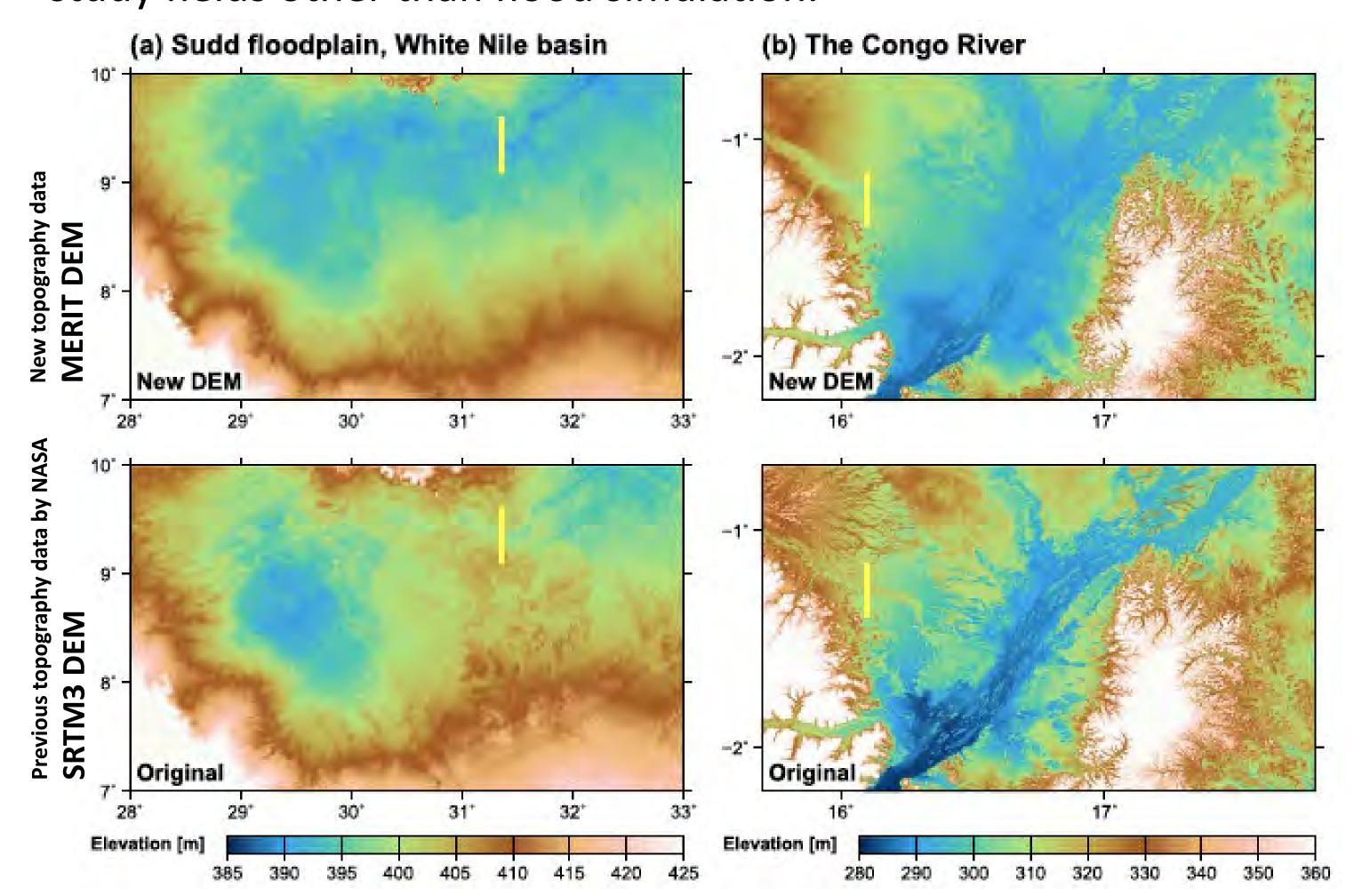
Our laboratory is developing a framework for global-scale flood simulation system, by utilizing the high-resolution satellite topography datasets (right figure). In addition, we aim to achieve real-time flood hazard forecast and future flood risk assessment under climate change, by integrating weather forecast data and advanced technology on big-data handling.



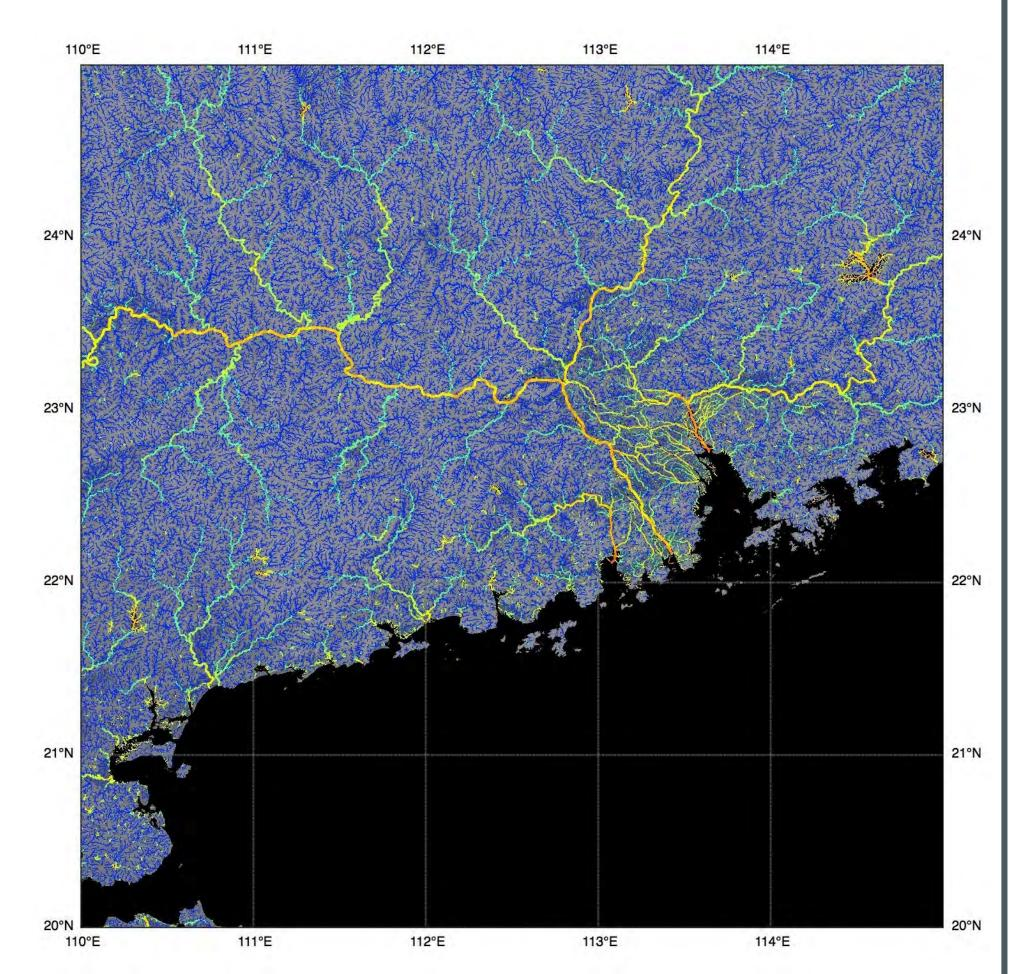
## High-resolution & high-accuracy global topography datasets

High-accuracy topography data is essential for precise flood simulation. However, most satellite-derived topography maps contain various errors, which degrades the accuracy of flood simulation.

Our laboratory is developing high-accuracy and high-resolution topography datasets, based on the state-ofthe-art techniques on big-data handling. Our topography datasets are now used by many researchers in various study fields other than flood simulation.



MERIT DEM: A precise topography by multi-component error removal High accuracy topography map was developed by combining multiple satellite data and The first world map of river width, based on the removing multiple error components. Now widely used in various research fields. satellite-derived high-resolution water body data.



**GWD-LR: Global River Width Data**