SEKIMOTO LAB.

[Urban Computing - Science for Human and Urban System -]

Department of Human and Social Systems

Human Centered Urban Informatics

Department of Civil Engineering
Department of Advanced Interdisciplinary Studies
Center for Spatial Information Science

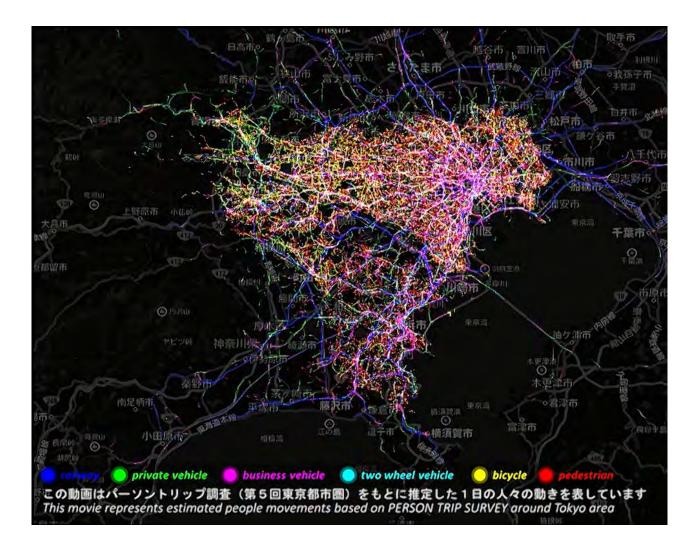
http://sekilab.iis.u-tokyo.ac.jp

By acquiring, integrating, and analyzing the big and heterogeneous spatial data of people, things, and events, we aim to comprehend the past, now and future of urban system to discover and tackle the major issues that cities face.

Estimating People Flow by Sensing and Modeling Human Behavior

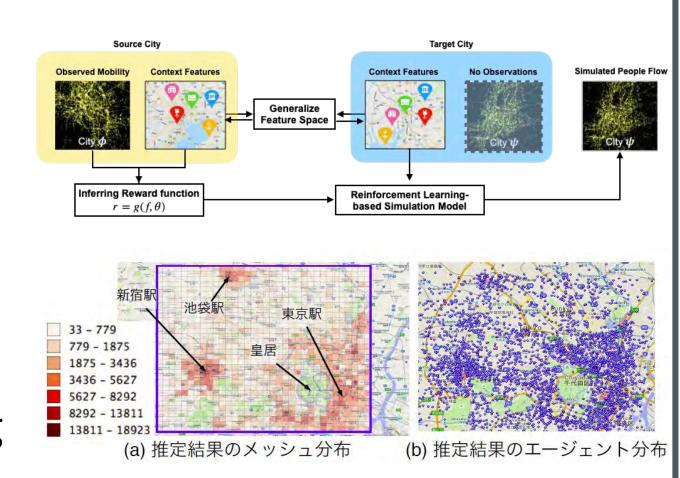
People Flow Dataset Reconstruction

Develop minute-to-minute people mass movement location data and provide the public datasets to society.



Human Mobility Modeling

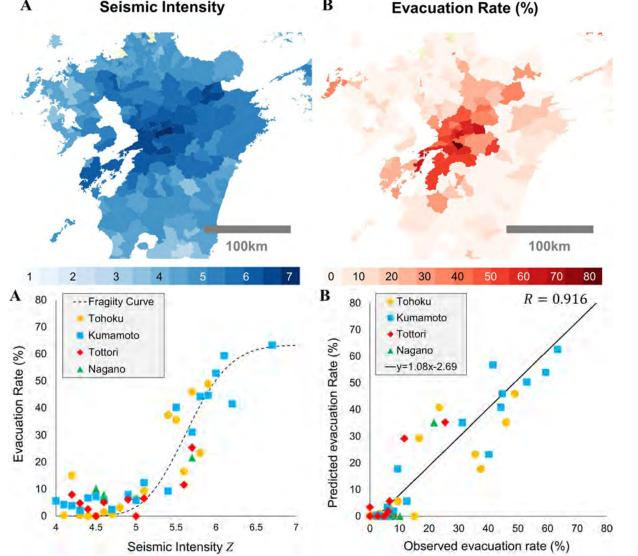
Develop reinforcement learning-based approach for modeling and simulation of people mass movement using the GPS data



Unravelling People Movement in Various Contexts

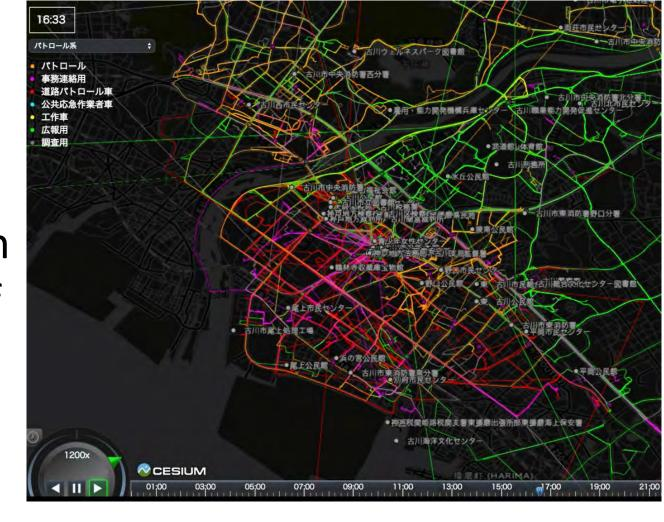
Human Mobility Analysis in Disasters

Measure the anomaly of people flow in cities to disasters using GPS Data collected from smartphones.



Public Vehicle Analysis

Analysis public vehicle use with GPS data and the possibility of use optimization.



> Prompt and Low Cost Urban Infrastructure Monitoring System


Road Monitoring

Monitor road damage by image processing using smartphone and deep learning at low cost.



Urban Sky Monitoring

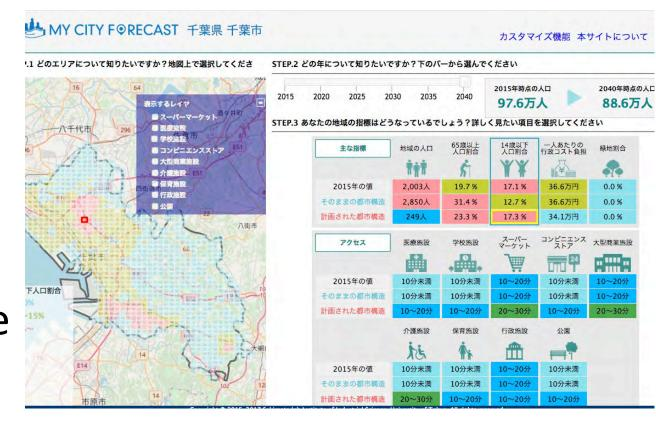
Monitoring aircraft above the city and measuring traffic volume by image processing techniques.



> Operating Cities by Designing and Establishing Information Distribution

Urban Planning Simulator

Simulate future urban structure and visualize the results with familiar indicators.



https://mycityforecast.net

Distribution of Geospatial Information

Promote distribution of geospatial information held by the public and private sectors.



https://www.geospatial.jp

